

University of Southern Maine USM Digital Commons

#### Presentations

Casco Bay Estuary Partnership (CBEP)

2010

# The Maine Rivers Fish Assemblage Assessment: Application to the Presumpscot River in 2006 (2010 State of the Bay Presentation)

Chris O. Yoder

Lon E. Hersha Midwest Biodiversity Institute

Edward T. Rankin *Ohio University* 

Follow this and additional works at: https://digitalcommons.usm.maine.edu/cbep-presentations

#### **Recommended Citation**

Yoder, C. O., Hersha, L.E., & Rankin, E.T. (2010). The Maine Rivers Fish Assemblage Assessment: Application to the Presumpscot River in 2006 (2010 State of the Bay Presentation). [Presentation slides]. Portland, ME: University of Southern Maine, Muskie School of Public Service, Casco Bay Estuary Partnership.

This Book is brought to you for free and open access by the Casco Bay Estuary Partnership (CBEP) at USM Digital Commons. It has been accepted for inclusion in Presentations by an authorized administrator of USM Digital Commons. For more information, please contact jessica.c.hovey@maine.edu.

### THE MAINE RIVERS FISH ASSEMBLAGE ASSESSMENT: APPLICATION TO THE PRESUMPSCOT RIVER IN 2006

Chris O. Voder, Research Director Ion E. Hersha, Research Associate Center for Applied Biogssessment and Biocriteria Advest Biodiversity Institute Columbus, OH

Edward T. Rankin, Senior Research Associate Voinovich School for Leadership & Public Affairs Ohio University The Ridges Athens, OH 45701

Major River Basins in New England
Since Linked Projects:
Di 1. Maine rivers fish assemblage
assessment (2001-2007)
2. Connecticut R. fish assemblage
assessment (2008-9).
3. Regional EMAP - New England
rivers assessment (2008–9); part
based on NRSA probabilistic sites
draw.
5 Salmonid age classes



Center for Applied Bioassessment & Biocriteria Midwest Biodiversity Institute P.O. Box 21561 Columbus, OH 43221-0561

Maine Rivers Fish Assemblage Assessment: Development of an Index of Biotic Integrity for Non-wadeable Rivers

MBI Itschnical Report MBI/2008-11-2

March 8, 2009

Chris O. Yoder, Principal Investigator Roger F. Thoma, Senior Research Associate Lon E. Hersha, Research Associate Center for Applied Bioassessment & Biocriteria Midwest Biodiversity Institute P.O. Box 21561

Columbus, OH 43224:05

Edvard Fertankin, Senior Reparch Associate Ohio University. Venezich School for Braderskie and Public vitairs The Ridges, Bulling 12 Athens, OH 145701

Brandon H. Kulik and Bryan B. Abel Kleinschmidt Associates 75 Main Street Pittsfield, ME 04967 Midwest Biodiversity Institute P.O. Box 21561 Columbus, OH 43221-0561

#### blage Assessment:

rs Results te to Allagash Ft. Fairfield o to Calais Vew Brunswick border

istribution Atlas

n Assemblage Index for


1-06-1

& Biocriteria itute

561

l John M. Audet 's





Kennebec River: Bingh Androscoggin River: Br Sebasticook River: Pit

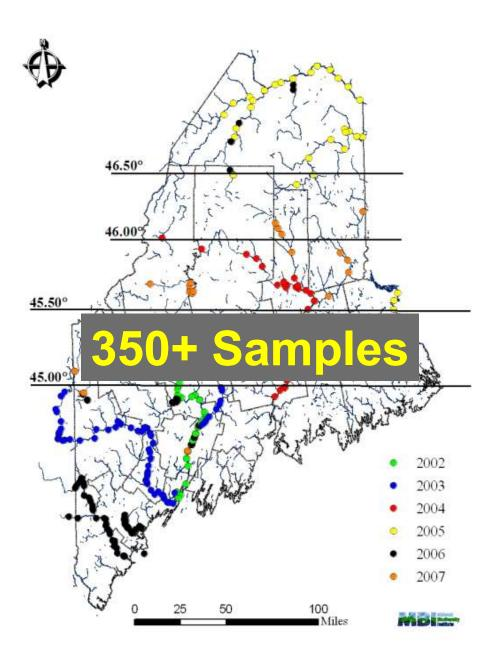


Why Knowledge of the Fish Assemblage is Important *Current Issues:* 

• We used to say this just about Maine, but it applies to the rest of New England.

species and their respective influence.

- Naturally Depauperate Fauna cold water, coastal drainages - "how will these respond?"
- Assess Potential Conflicts with High Profile Restoration Goals – do non-native species pose an unintentional deterrent?



#### Kennebec River (2002-6)

- Wyman Dam to Merrymeeting Bay (30 sites, 2 test areas)
- Follow-up Waterville to Augusta (2002-6)

#### Androscoggin River (2003)

Errol, NH to Merrymeeting Bay (51 sites)

#### Sebasticook River (2003)

Douglas Pond to Winslow (9 sites)

#### Penobscot River (2004)

 N. Br. To Hamden (40 sites); included
 W. Br., E. Br., 5 additional tributaries

#### Northern Maine Rivers (2005-6)

 St. John (14 sites), Allagash (8 sites), Aroostook (10 sites), St. Croix (12 sites)

#### Southern Maine Rivers (2006)

- Presumpscot R. (22 sites)
- Saco R. (32 sites)

#### Miscellaneous Maine Rivers (2007)

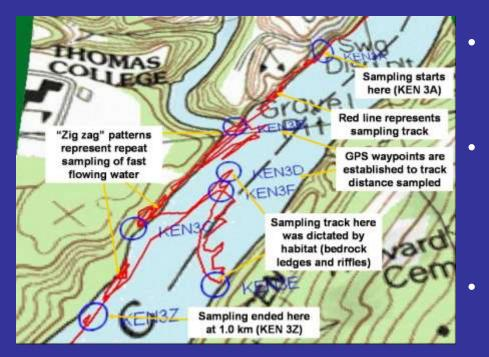
- Mattawamkeag R., Rapid R., Moose
  - R., Moosehead Outlets, Dead R., E.
  - Br. Penobscot (22 sites)



### Standardized Approach:

- SALAN MARKAN SALANG SALAN S
- Pulsed D.C. boat electrofishing effort indexed to distance
- Electrode array customized for Maine river conditions
- Intensive survey design mainstem & non-wadeable tribs.
- Field water quality and habitat data
- July September index period





- Sampling guided by a QAPP
- Standardized sampling to yield comparable data
- All representative habitat types within each site

Geo-referenced sample site location and sample track

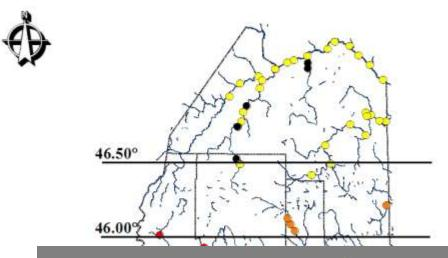
Fish are identified to species, enumerated, and weighed

DELT anomalies recorded





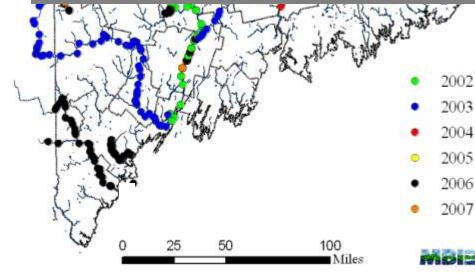




#### Maine Rivers Fish Assemblage Assessment: 2002-7



Key First Task - Understand Current Distribution of Riverine Fish Species: Maine Rivers Fish Distribution Atlas





### Cold Water Species: Non-Salmonids (Indigenous Natives)

13

# Common white sucker (adult life stage)

70 80 90 300 mm 10 20 30 40 50 60 70 1

Carl Anno 1

10

MADE IN U.S.

20 30 40

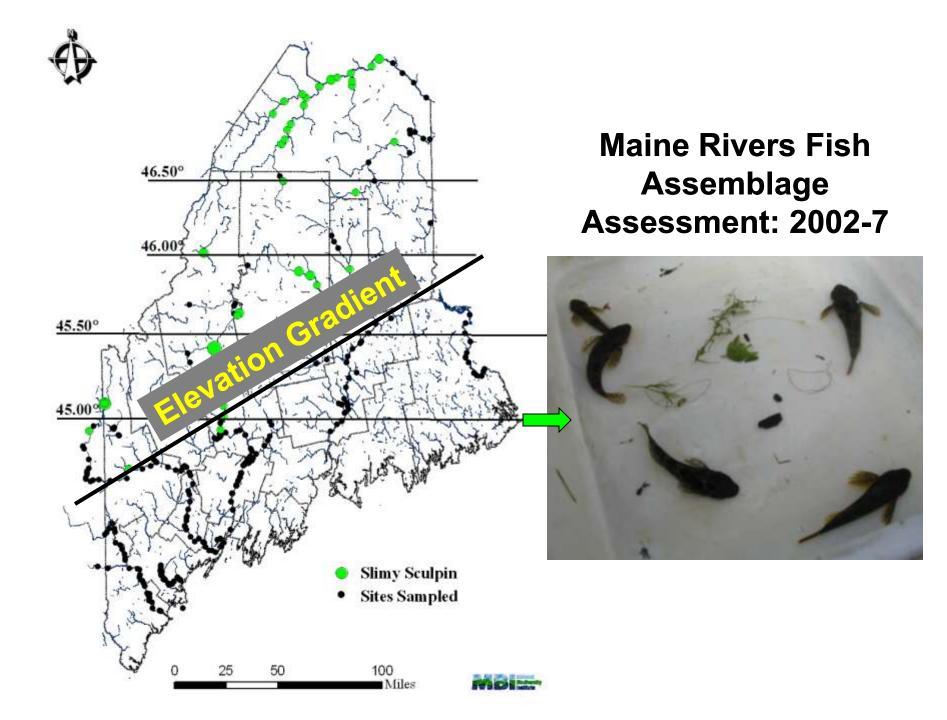
### Slimy sculpin

**Burbot** 

0, 70, 80, 90, 300 10, 20, 30, 40, 50, 80, 70, 80, 90, 40, 30

And and And Manual

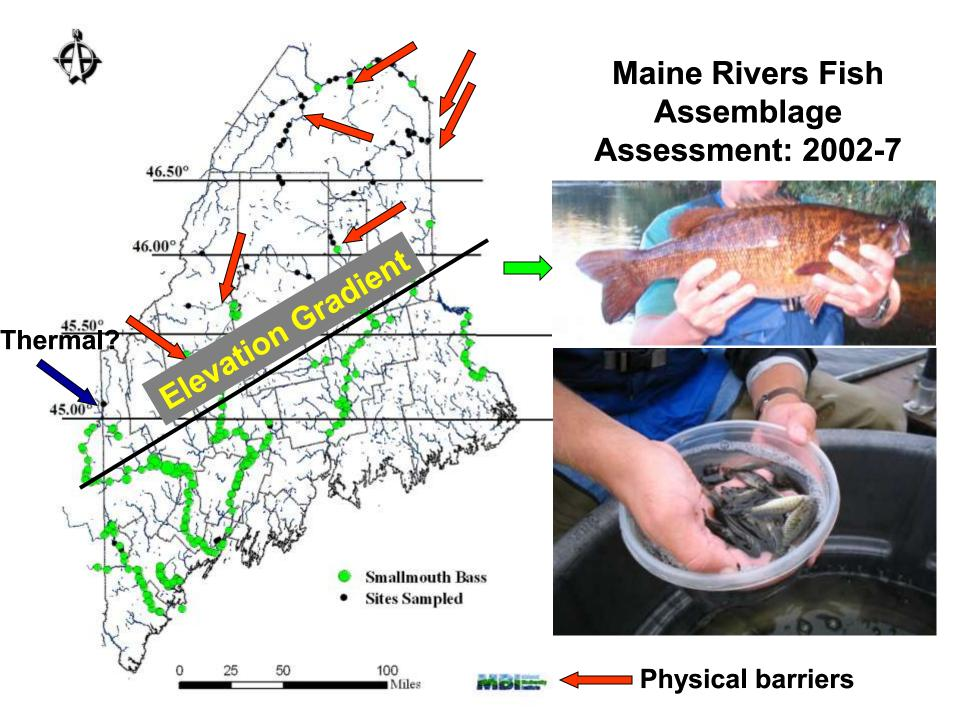
### Lake chub



## **Introduced Species**

*steinschmidt* 

Smallmouth bass (adult life stage) (Introduced Naturalized c. 1870)



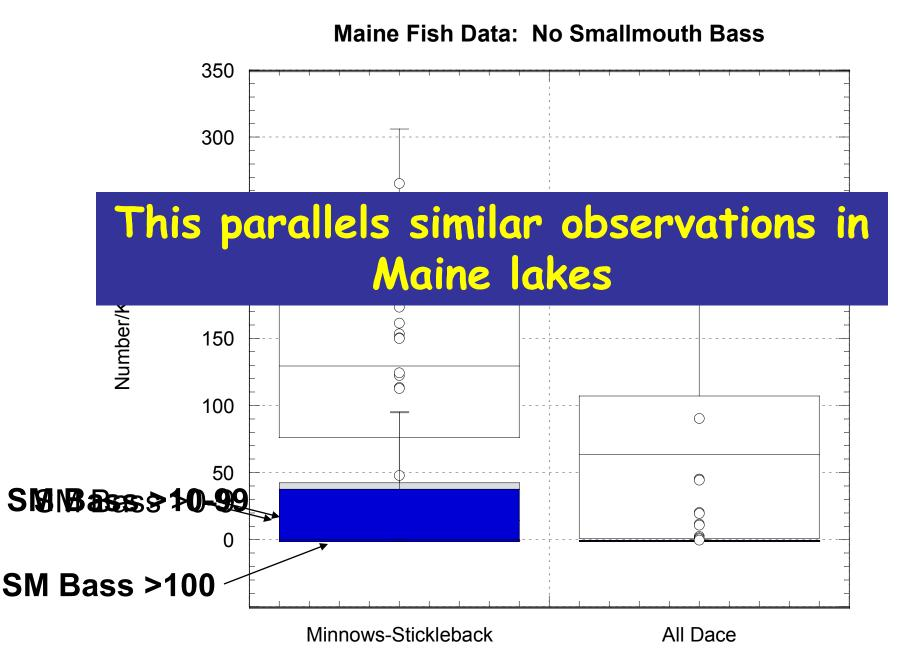


Table 1. Native, tolerance, habitat, foraging, and reproductive guild designations and other notes on the distribution and occurrence of 60 fish species documented or suspected to occur in Maine' non-wadeable rivers. Sources for guild and metric assignments appear in the footnotes (scientific nomenclature adheres to Nelson et al. 2004).

Species	Native Status <sup>1</sup>	Environmental Tolerance <sup>2</sup>	Target Fish Classification <sup>7</sup>	Common Habitat(s) <sup>4</sup>	Spatial Occurrence <sup>3</sup>	Thermal Guild <sup>6</sup>	Foraging Guild <sup>7</sup>	Reproductive Guild <sup>®</sup>	Habitat Guild <sup>o</sup>	Notes
Petromyzondia										
Sea lamprey (Pl				CO				2001		and
Acipenseridae										
SI										P 2006
Atlantic sturged				e ci	00		40	Ch		2005 and.
Anguillidae		entic		50	62				251	
American eel (										
chile i cali cer a										
	rd	ed 1	thus	fa	r ir		<b>Na</b>	ine's	<u>5</u> [	ivers ,
Clupeidae Blueback herrit	rd	ed 1	thus	fa	r ir	n /	Na	ines	5 r	
Clupeidae Blueback herrit Alewife (Alosa	rd		thus		r ir		Na		s r	lected.
Clupeidae Blueback herrit		ed 1 M						ine's		
Clupeidae Blueback herrin Alewife (Alosa American shad (Alosa sapidissima) Gizzard shad (Dorosoma cepedianum)	N	М	А	R1,T1-2	с	М	Р		W	lected. Mostly y-o-y, few adults collected.
Clupeidae Blueback herrin Alewife (Alosa American shad (Alosa sapidissima) Gizzard shad (Dorosoma cepedianum) Cyprinidae	N	М	A [MG]	R1,T1-2	C na	М	Р		W	Mostly y-o-y, few adults collected.
Clupeidae Blueback herrin Alewife (Alosa American shad (Alosa sapidissima) Gizzard shad (Dorosoma cepedianum) Cyprinidae Lake chub (Couesius plumbeus)	N	М	А	R1,T1-2 na	с	M E S E	P D	PS L	W W	lected Mostly y-0-y, few adults collected. Collected in Kennebec R. in 2000.
Clupeidae Blueback herrin Alewife (Alosa American shad (Alosa sapidissima) Gizzard shad (Dorosoma cepedianum) Cyprinidae	N IC N	М	A [MG] [FD]	R1,T1-2 na R1	C na N	М	P D BI	PS L NGL	W W B	Mostly y-o-y, few adults collected.
Clupeidae Blueback herrin Alewife (Alosa American shad (Alosa sapidissima) Gizzard shad (Dorosoma cepedianum) Cyprinidae Lake chub (Couesius plumbeus) Common carp (Cyprinus carpio) Common shiner (Luxilis cornutus)	N IC N	M T I T	A [MG] [FD] MG	R1,T1-2 na R1 T1-2	C na N C All All	M E S E E E	P D BI	PS L NGL V	W W B W	lected Mostly y-0-y, few adults collected Collected in Kennebec R. in 2000.
Clupeidae Blueback herrin Alewite (Alosa American shad (Alosa sapidissima) Gizzard shad (Dorosoma cepedianum) Cyprinidae Lake chub (Couesius plumbeus) Common carp (Crprinus carpio)	N IC N E N	M T I T	A [MG] [FD] MG FD	R1,T1-2 na R1 T1-2 R1-T1	C na N C All All	M E S E E E	P D BI O I	PS L NGL V	W W W W W	lected Mostly 9-0-9, few adults collected. Collected in Kennebec R. in 2000
Clupeidae Blueback herrin Alewife (Alosa American shad (Alosa sapidissima) Gizzard shad (Dorosoma cepedianum) Cyprinidae Lake chub (Couesius plumbeus) Common carp (Cyprinus carpio) Common shiner (Luxilis cornurus) Golden shiner (Notemigonus crysoleucas)	N IC N E N,IS N U	M T T M T I M	A [MG] [FD] MG FD MG	R1,T1-2 na R1 T1-2 R1-T1 R2,11	C na N C All All S C	M E E E E E E E	P D BI O I	PS L NGL V	W W B W W	lected Mostly y-o-y, few adults collected. Collected in Kennebec R. in 2000 Merrymeeting Bay and lower Kennebec
Clupeidae Blueback herrin Alewife (Alosa American shad (Alosa sapidissima) Gizzard shad (Dorosoma cepedianum) Cyprinidae Lake chub (Couesius plumbeus) Common carp (Cyprinus carpio) Common shiner (Luxilis cornutus) Golden shiner (Notropis bitrenatus)	N IC N E N,IS	M T T M T I	A [MG] [FD] MG FD MG MG	R1,T1-2 na R1 T1-2 R1-T1 R2,11 R2	C na N C All All	M E S E E E	P D BI O I	PS L NGL V	W W W W W	lected Mostly y-o-y, few adults collected. Collected in Kennebec R. in 2000 Merrymeeting Bay and lower Kennebec

1 After Halliwell (2005): N - native, B - exotic of inter-continental origin, IC - introduced of intracontinental origin, IS - introduced of interstate origin, IM - introduced and managed, U - undetermined origin.

<sup>2</sup> I - highly intolerant; 8 - sensitive (moderately intolerant); M - intermediate; P - moderately tolerant; T - highly tolerant; sources used include Ohio EPA (1987), Whittier and Hughes (1998), Halliwell et al. (1999), Langdon (2001)

<sup>3</sup> After Bain and Meidler (2000) | FS = fluvial specialist; FD = fluvial dependent; MO = macrohabitat generalist; A = anadromous; [] = designations in brackets were not classified by Bain and Meidler (2000).

\* R1 - high gradient riverine, R2 - low gradient riverine, I1 - impounded riverine, T1 - tidal riverine freshwater, T2 - tidal embayment brackish

\*Spatial distribution within the state: C - primarily coastal rivers; S - primarily south of 46.000° latitude; N - primarily north of 45.500° latitude; U - ubiquitous statewide occurrence.

<sup>4</sup> After Hokanson (1977), S - temperate stenotherm, M - temperate mesotherm, E - temperate eusytherm.

After Goldstein and Simon (1999); H - herbivore, D - detritivore, I - invertivore, BI - benthic insectivore, C - top carnivore, P - piscivore, O - generalist, O - omnivore, P - planktivore.

<sup>1</sup> After Ohio EPA (1987) and Hughes et al. (1998), NGL - non-guarding lithophill imple lithophill, LN - lithophill, N - vegetation, P - psammophil [sand-fine gravel], CN - cavity nester, VN - vegetation nester, PN - psammophil nester.

#### **Tiered Aquatic Life Use Conceptual Model: Draft Biological Tiers**

(10/22 draft)

Natural structural, functional, and taxonomic integrity is preserved.

Structure and function similar to natural community with some additional taxa & biomass; no or incidental anomalies; sensitive non-native taxa may be present; ecosystem level functions are fully maintained

6

The Biological Condition Gradient: A conceptual model for interpreting detrimental change in aquatic ecosystems

### Susan P. Davies and Susan K. Jackson (Ecological Applications 16:4, 2006)

conspicuously unbalanced distribution of major groups from that expected; organism

complexity and redundancy; increased build up or export of unused materials.

Extreme changes in structure; wholesale changes in taxonomic composition; extreme alterations from normal densities; organism condition is often poor;

anomalies may be frequent; ecosystem functions are extremely altered.

### LOW — Human Disturbance Gradient — → HIGH

Development of tools & methods to ascertain the status of native riverine fish assemblages is a major goal of this project

# Cold Water Assemblages

The "assumed baseline" for the Biological Condition Gradient applicable to Maine's large rivers

#### **BCG Based Conceptual Model: Maine Riverine Fish Assemblage**

Native inland freshwater & diadromous species (Atlantic salmon, alewife, American shad, American eel, brook trout, native cyprinids, white & longnose sucker)

Same as tier 1 except: non-native salmonid species with naturalized populations may co-occur with brook trout.

Some native diadromous species are reduced in abundance; shifts towards intermediate tolerances and mesotherms; brook trout are reduced or replaced by non-native naturalized salmonid species.

6

Some native diadromous species are rare or absent; moderately tolerant species predominate; brook trout are absent; non-native mesotherms & eurytherms present; anomalies present.

Native diadromous species are absent or if present by interventions; some native cyprinids are absent, replaced by tolerant and moderately tolerant species;

3

brook trout are absent; non-native salmonids are non-reproducing; non-native eurytherms usually predominate; anomalies present.

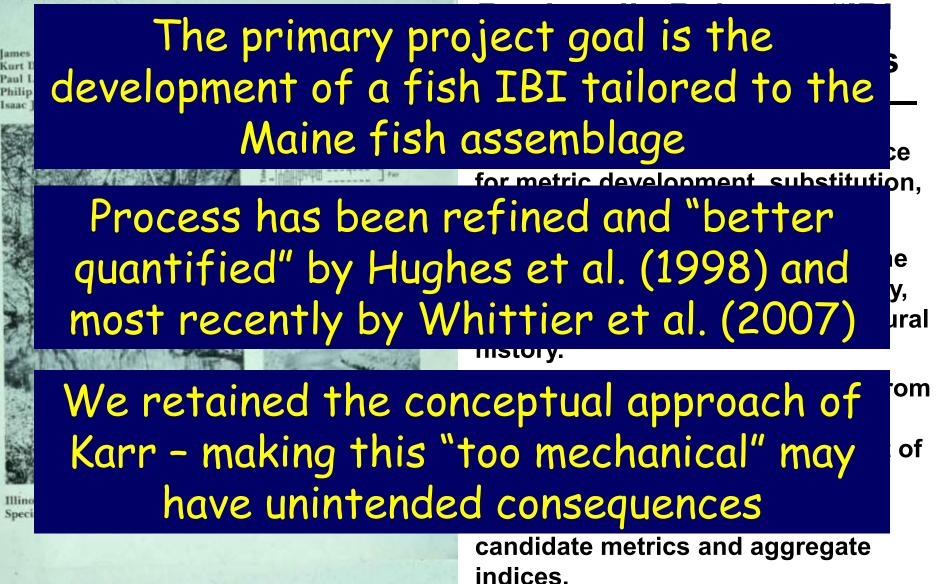
Native diadromous species rare or absent; tolerant species predominate and may become numerous (enrichment); species richness reduced in some cases

*(toxic impacts); non-native eurytherms predominate; anomalies frequent.* 

LOW — Human Disturbance Gradient — → HIGH

Assessing Biological Integrity in Running Waters A Method and Its Rationale

### **Guidelines for Deriving**



# "Unique" Character of the Riverine Fish Fauna of Maine

- Post-glacial ingress defined "baseline" fauna
- Maine Rivers "constrained" to Gulf of Maine.
- One brief connection to St. Lawrence & none to Connecticut & western river basins.
- Curry (2007): Late glacial impacts on dispersal and colonization of Atlantic Canada and Maine by freshwater fishes. Quaternary Research 67(2): 225-233.
- Several "warmwater" species common to this latitude in other regions are not indigenous (blackbass, pike, muskellunge, crappie).

## "Traditional" IBI vs. Interim Maine IBI

#### <u>"Traditional IBI Metrics:</u>

- 1. Native species richness\*
- 2. Darter Species
- 3. Sucker Species
- 4. Sunfish Species
- 5. %Intolerant species
- 6. %Tolerant species\*
- 7. %Omnivores
- 8. %Insectivores
- 9. %Top carnivores
- 10. %Hybrids
- 11. %Diseased individuals
- 12. Number of individuals

### **Interim Maine IBI Metrics:**

- 1. Indigenous species richness
- 2. Native cyprinids (less fallfish)
- 3. %Adult white/longnose biomass
- 4. %Blackbass
- 5. %Fluvial specialist/dependent
- 6. %Macrohabitat generalists
- 7. %Benthic insectivores
- 8. Temperature stenotherms
- 9. %Native salmonids
- **10.Non-guarding lithophils**
- 11.%DELT anomalies
- 12.Non-indigenous species
- \* Metrics in white are "positive" \* metrics in red are "negative"

### **Interim Maine Rivers IBI Metrics & Scoring**

Metric	Scoring Equation	Scoring Ad	justments
		Score = 0	Score = 10
Native Species Richness	10 * (-0.2462 + (0.0828*numspec2)))	<3 sp.	<u>&gt;</u> 15 sp.
Native Cyprinid Species (excluding fallfish)	(10 * (0.4457 + (0.0109*allcyp_ff) - (0.00005629 * (allcyp_ff <sup>2</sup> ))))	Eq <sup>1</sup>	Eq
Adult white & longnose sucker biomass	(10 * (0.3667 + (0.008*ws_Ins_pb) - (0.000023592 * (ws_Ins_pb <sup>2</sup> ))))	0	≥128 kg/km
%Native Salmonids	(10 * (0.9537 + (0.0000000039*nat_salm) - (0.000078892 * (nat_salm <sup>2</sup> ))))	0	<u>&gt;</u> 20%
%Benthic Insectivores	10 * (0.010966*benth_pc_n)	0	<u>&gt;</u> 91.2%
%Blackbass	10 - (10 * (-0.09684 + (0.5638*log10(blackbass))))	Eq	0
%Fluvial Specialist/Dependent	(10 * (0.2775 + (0.0073*fluv_pc_n)))	0%	Eq
%Macrohabitat Generalists	10 - (10 * (0.1017 + (0.0096*macro_gen)))	>90%	Eq
Temperate Stenothermic Species	(10 * (0.7154 + (0.4047*(log10(steno)))))	0 sp.	>5 sp.
Non-guarding Lithophilic Species	(10 * (0.2979 + (0.8975*log10(lith_ng))))	<1	>10
Non-indigenous Species	10 - (10 * (0.1063 + (0.3271*Non-indigenous_sp) - (0.029*(Non-indigenous_sp <sup>2</sup> ))))	<u>&gt;</u> 5	0
%DELT Anomalies	10 - (10 * (0.8965 + (0.1074*log10(delta))))	Eq	0

<sup>&</sup>lt;sup>1</sup> No scoring adjustments are necessary; scoring determined by equation (Eq) across entire metric scoring range of 0-10.

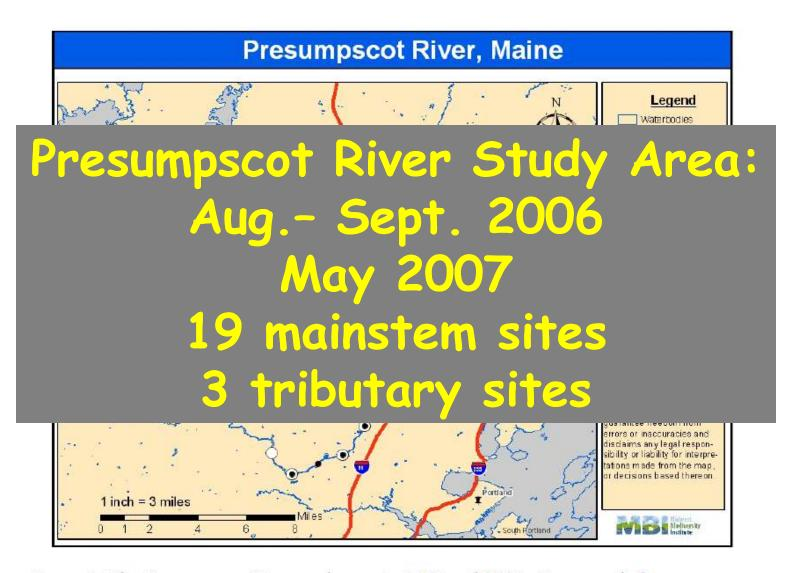
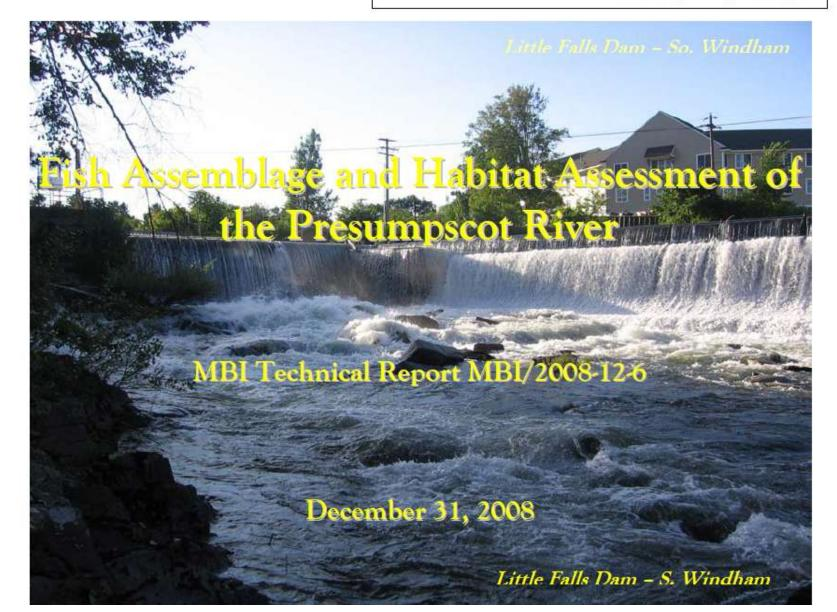


Figure 2. The Presumpscot River study area in 2006 and 2007. Open symbols represent 2006 sampling locations; closed circles represent 2007 sampling locations. Major waterbodies and interstate highways are shown.



Center for Applied Bioassessment & Biocriteria Midwest Biodiversity Institute P.O. Box 21561 Columbus, OH 43221-0561



Page

#### TABLE OF CONTENTS

#### Section - Heading/Subheadings

Summary, Conclusions, and Recommendations	<i>iv</i>
List of Tables	X
List of Figures	xi
List of Plates	
Acknowledgements	
INTRODUCTION	
Maine Rivers Fish Assemblage Assessment	1
Presumpscot River Fish Assemblage Assessment	2
Background and Management Issues	
Water Quality and Habitat Classifications	
STUDY AREA DESCRIPTION	
Natural Setting	
Impacts and Alterations	
METHODS	
General Scope and Design	
Equipment Specifications	
Field Data Recording	
Crew Composition and Logistics	
Habitat Assessment	
Sampling and Survey Design	
Data Management and Analysis	

MBI

- •28 fish species; 23 indigenous, 5 nonindigenous
- American eel most numerous (numbers & biomass)
- Median 7 species/site (4-15)
- Average 199 fish/km; 18.9 kg/km
  Tribs. produced more fish (523/km)
  Macrohabitat generalists > fluvial
  - dependent/specialist species

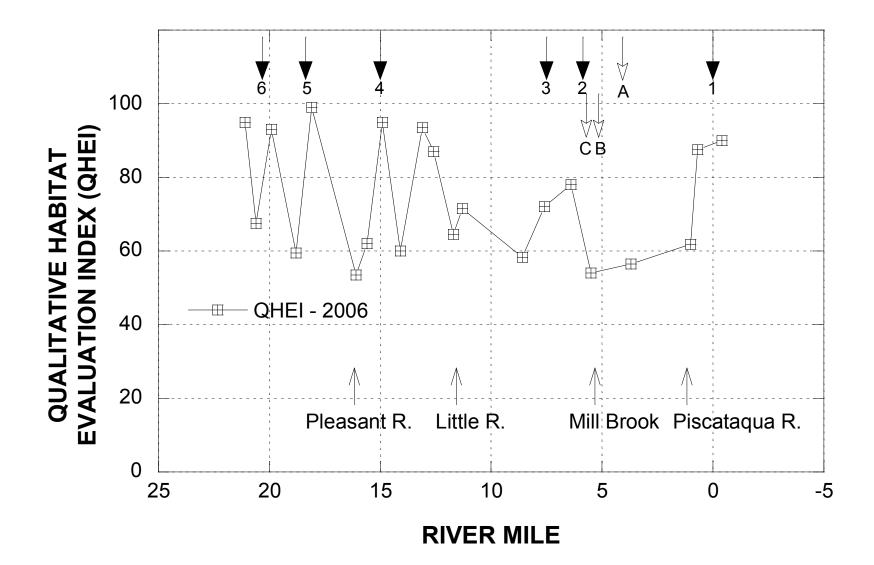
Midwest Biodiversity Institute	Qualitative	e Habitat	Evaluation Index F	Field Sheet	(	QHEI Score:	
River Code:	RM:	Stream:					
Site Code:	Project Code:	Location:					
Date:	Scorer:	Latitude:		Longitude:			
1.) SUBSTRATE (Check ONLY Two S	Substrate TYPE BOXES; Estimate % p	ercent					
TYPE POOL	RIFFLE	POOL R	IFFLE SUBSTRATE ORIGIN	SUBS	TRATE QUALITY		
BLDR/SLBS [10]	-GRAVEL [7]		Check ONE (OR 2 & AVE	RAGE) Check	ONE (OR 2 & AVERAGE)		
🗆 🗆 - Lg BOULD [10]	 - SAND [6]		-LIMESTONE [1]	SILT:	SILT HEAVY [-2]		Substrate
BOULDER [9]	BEDROCK [5]		-TILLS [1]		SILT MODERATE [-1]		
	DETRITUS [3]		-WETLANDS [0]		SILT NORMAL [0]		
-HARDPAN [4]	-ARTIFICIAL [0]		-HARDPAN [0]		SILT FREE [1]		Max 20
			-SANDSTONE [0]	EMBEDDED _	EXTENSIVE [-2]	'	
			-RIP / RAP [0]	NESS: -	MODERATE [-1]		
NUMBER OF SUBSTRATE TYPES:	-4 or More [2]		-LACUSTRINE [0]	-	NORMAL [0]		
(High Quality Only, Score 5 or >)	-3 or Less [0]		-SHALE [-1]	-	NONE [1]		
			-COAL FINES [-2]				
COMMENTS:							
	over type a score of 0 to 3; see back for			_	MOUNT: (Check ONLY one	eor	C
(Structure) UNDERCUT BANKS [1]	TYPE: Score All That Occur POOLS > 70 cm [2		BOWS, BACKWATERS [1]		heck 2 and AVERAGE) EXTENSIVE > 75% [11]		Cover
OVERHANGING VEGETATIO			UATIC MACROPHYTES [1]		MODERATE 25 - 75% [7]		
SHALLOWS (IN SLOW WAT			GS OR WOODY DEBRIS [1]		SPARSE 5 - 25% [3]		Max 20
ROOTMATS [1]	<u> </u>				NEARLY ABSENT < 5% [1]		
COMMENTS:							
3.) CHANNEL MORPHOLOGY: (Che	eck ONLY one PER Category OR check	2 and AVERAG	E)				
SINUOSITY DE	VELOPMENT CHANNELIZ	ATION	STABILTIY	MODIFICATIONS / C	DTHER		
	-EXCELLENT [7] -NONE		-HIGH [3]	SNAGGING		IENT	Channel
	-GOOD [5] -RECO		-MODERATE [2]	-RELOCATION	_		
••	-FAIR [3] -RECO		-LOW [1]			DINC	Mar. 20
-NONE [1]	-POOR [1] -RECEI	/ERY [1]			-BANK SHAI ANNEL MODIFICATIONS	PING	Max 20
COMMENTS:							
				A	king Downstream		
	OSION (check ONE box PER bank or o			0	ang Downstream		
<u>RIPARIAN WIDTH</u> L R (Per Bank)	L R (Most Predominant Per Ban		<u>00 Meter RIPARIAN)</u> L R	-	<u>BANK EROSION</u> L R (PerBank)		Riparian
□ □ -VERY WIDE > 100m [5]	-FOREST, SWAMP [3]	wy				1	sipanan
□ □ -WIDE > 50m [4]	-SHRUB OR OLD FIELD [2]	1			-MODERATE [2]		
-MODERATE 10 - 50m [3]	-RESIDENTIAL, PARK, NE	-	OPEN PASTURE, ROWC		-HEAVY / SEVERE	[1]	Max 10
	-FENCED PASTURE [1]						
-VERY NARROW < 5m [1]							

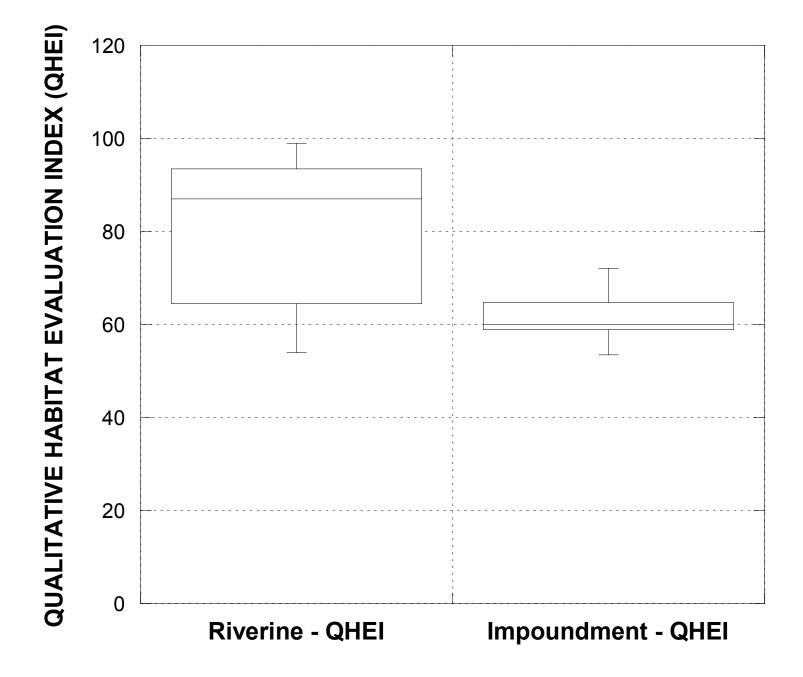
-NONE [0]

COMMENTS:

\_

Is Sampling Reach Repr Lat/Long (Beg): Lat/Long (Mid): Lat/Long (End): Lat/Long (X-Loc):	esentative of the Stream (Y/N) / If Not, Explain:	Major Suspected Sources of Impacts (Check All That Apply): None I Industrial WWTP I Ag S Livestock I Silviculture Construction I Urban Runoff
	Gear: Distance: Water Clarity: Water Stage: Canopy -% Open	CSOs Suburban Impacts Mining
7 7	First Sampling Pass A 1.0 clear 100 100	Channelization Riparian Removal Landfills
Subjective Aesthetic Rating Rating (1-10) Gradient: (1-10) Gradient: - Hi	Width Depth Depth Width Depth Ratio Depth Area Width Ratio	Notural FT
Stream Drawing:		
		X
4.		Yes/No
	Instructions for scoring the alternate cover metric: Each cover type should receive a score of between 0 and 3, Where: 0 - Cover type absent; 1 - Cover type present in very small amounts or if more common of marginal quality; 2 - Cover type present in moderate amounts, but not of highest quality or in small amounts of highest quality; 3 - Cover type of highest quality in moderate or greater amounts. Examples of highest quality include very large boulders in deep or fast water, large diameter logs that are stable, well developed rootwads in deep/fast water, or deep, well-defined, functional pools.	Is Stream Ephemeral (no pool totally dry or only damp spots) Is there water upstream? How Far: Is There Water Close Downstr How Far: Is Dry Channel Mostly Natural

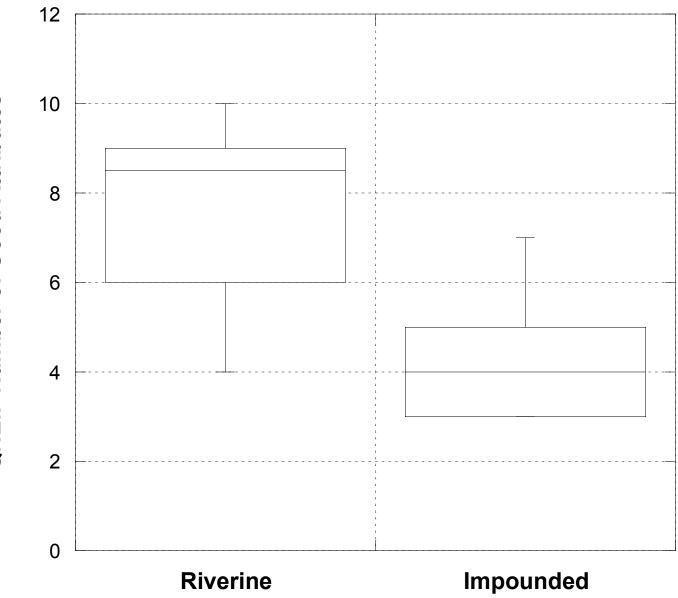




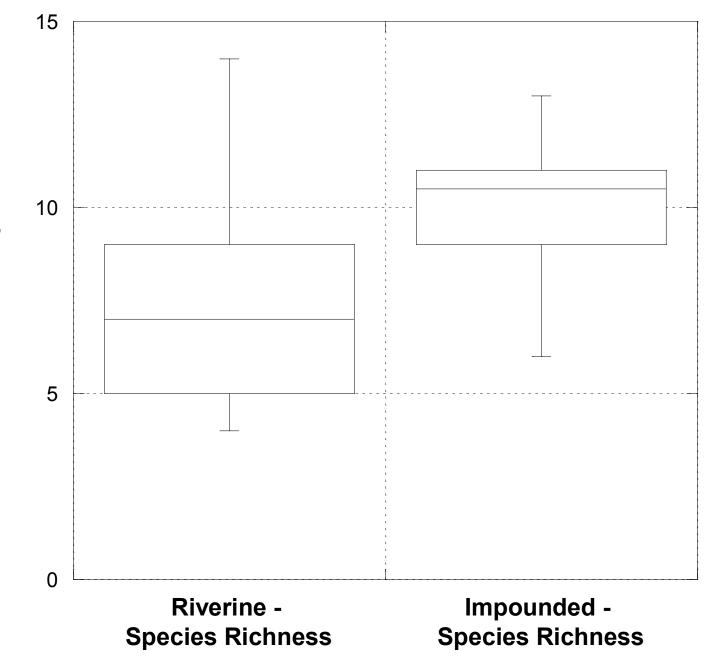
	Good Attributes		Modified Attributes		
Key QHEI Components River Gradient	No Channelization/Recovered Boulder, Cobble, Gravel Substrates Silr Free Substrates Good/Excellent Development Five or More Substrate Types Extensive-Moderate Cover Fast Current/Eddies Low-Normal Overall Embeddedness Max Depth > 1 m Low-Normal Riffle/Run Embeddedness	Good Habitat Attributes Impounded	Channeuzed or No Kecovery Silt/Muck Substrates Sparse or No Cover Max Depth < 70 cm Recovering Channel High/Moderate Silt Cover Fair-Poor Development Only 1-2 Cover Types Slow or No Flow High-Mod Riffle-Run Embeddedness No Riffle/Run	Total Modified Attributes	Modified: Good Ratio
Mile QHEI (ft/mile)	L M L R R R R O Silo No	S T	DR&M&HEOSHEN	Ĭ	Z
(20-001) Presumpscot River					
Year: 2006					
21.1 <b>87.0</b> 0.00		9		0	0.00
20.6 58.5 0.00		5		4	0.80
19.9 <b>87.0</b> 0.00		8		0	0.00
<b>19.1 52.5</b> 0.00		4	◆ ■ ■	3	0.75
18.8 <b>54.0</b> 0.00		3	★ ■ ■ ■ ■ ■	6	1.50
18.1 <b>90.0</b> 0.00		9		0	0.00
15.0 <b>55.0</b> 0.00		4	◆ ■ ■ ■	4	0.80
14.9 <b>88.0</b> 0.00		9		0	0.00
12.6 <b>81.5</b> 0.00		9		0	0.00
<b>8</b> .6 <b>53.0</b> 0.00		5		4	1.00
<b>7</b> .6 <b>66.0</b> 0.00		7		2	0.29
6.3 <b>74.0</b> 0.00		9		1	0.11
5.5 <b>52.0</b> 0.00		5		3	0.75
3.7 <b>41.5</b> 0.00		3		2	0.67

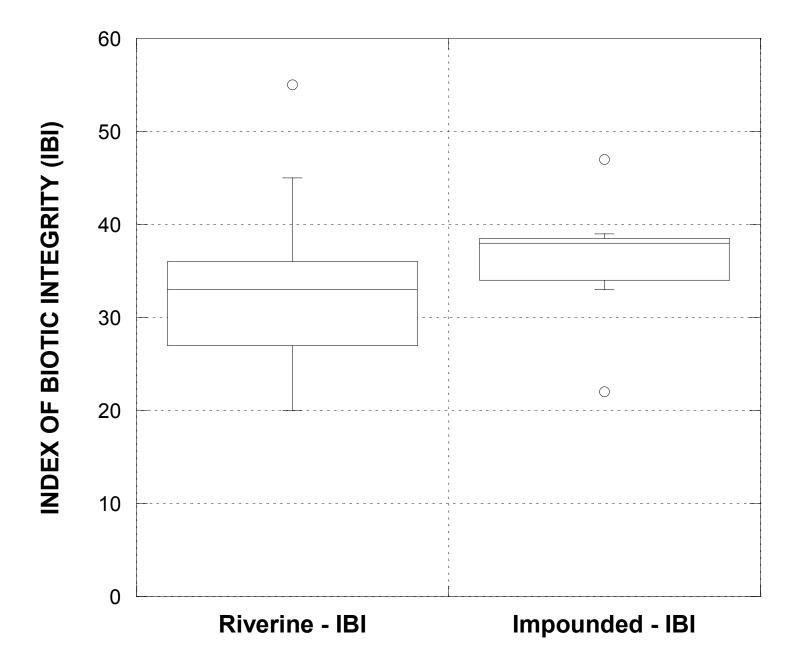
Table 5. QHEI matrix showing good and modified attributes at fish sampling locations in the Presumpscot River study area, 2006.



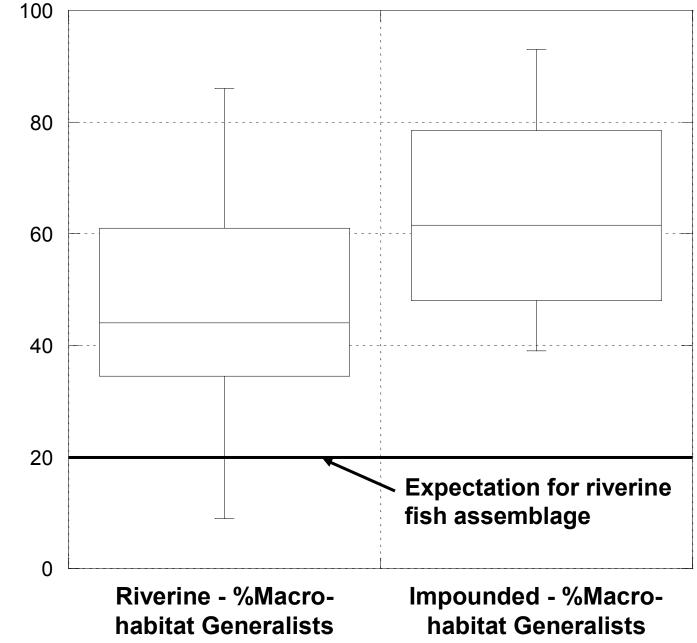


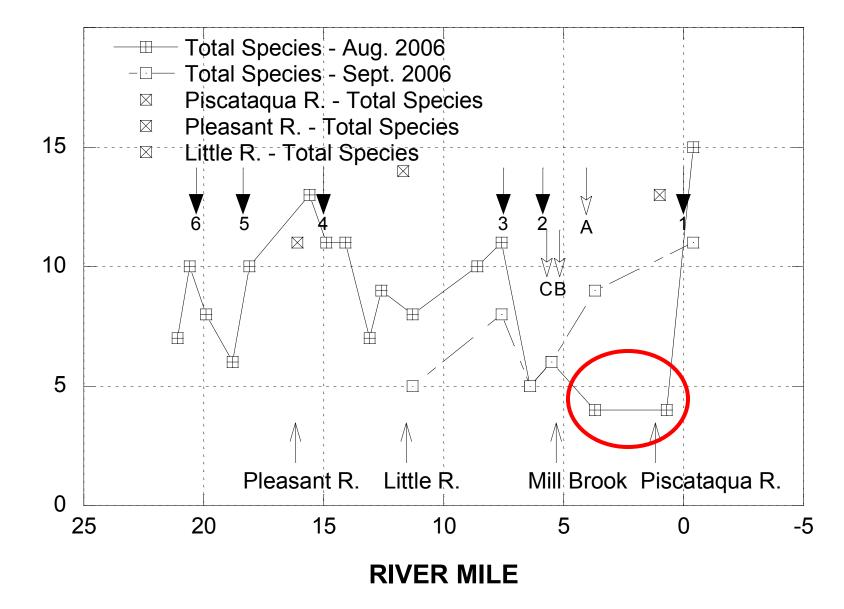
**Total Number of Species** 



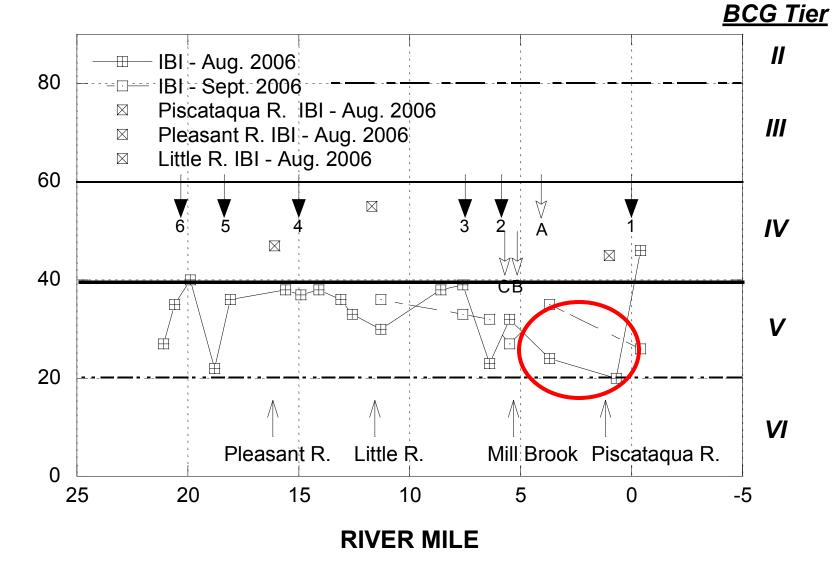








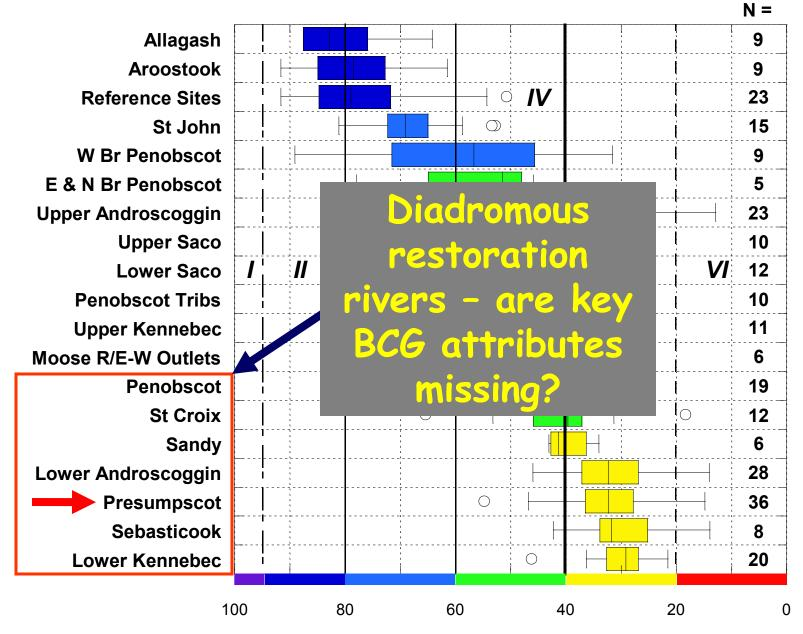
**Total Species Richness** 



Index of Biotic Integrity (IBI)

•Major wastewater discharges: Westbrook WWTP - 4.5 MGD; SAPPI 12.5 MGD process, 12 MGD cooling. Visual evidence of impacts beyond permit terms & conditions Suspected organic enrichment & possibly thermal impacts in lower mainstem Maine DEP cumulative effects assessment targeted in part to this finding

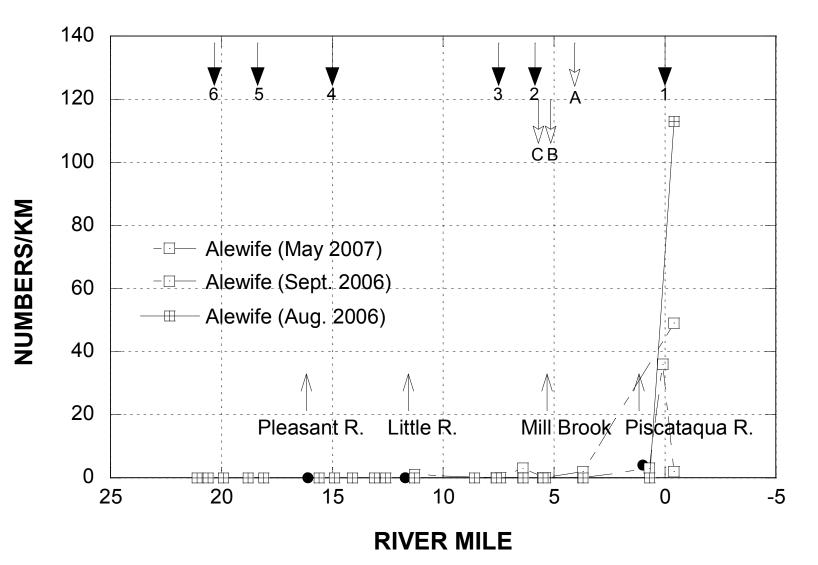
Maine Rivers Interim IBI Scores 2002-7

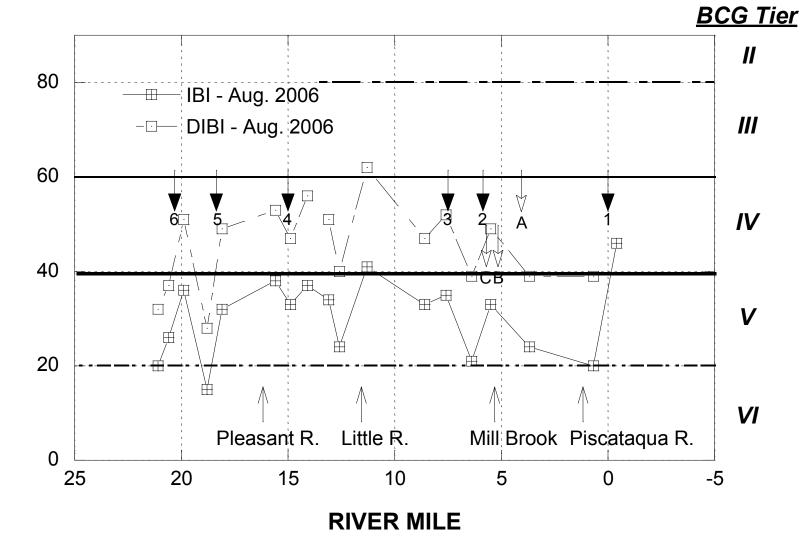


Maine Rivers Index of Biotic Integrity (IBI)

# Current Improvements to the Interim Maine Rivers IBI

- Diadromous species are not included except indirectly via other metrics
- Developed a set of diadromous metrics that include: #diadromous species; log rel. no. American eel; log rel. no. Clupeidae; log rel. no. Diadromous fish.
- Additive to "core" IBI does not "penalize" rivers that do not have diadromous fish.
- Continuing data collection in lower Kennebec & Sebasticook R.





Index of Biotic Integrity (IBI)

# Presumpscot River Fish Assemblage Conclusions

- Fish assemblage reflects hydromodifications (impoundment & flow).
  Few sites attain BCG tier IV (minimum CWA goal).
- Anadromous species restricted to lower
   7-8 miles of mainstem.
- Localized areas of "pollution" impacts need to perform stressor diagnosis.
- Intensity of hydromodification "overwhelms" riverine characteristics – will not be resolved by fish passage alone.